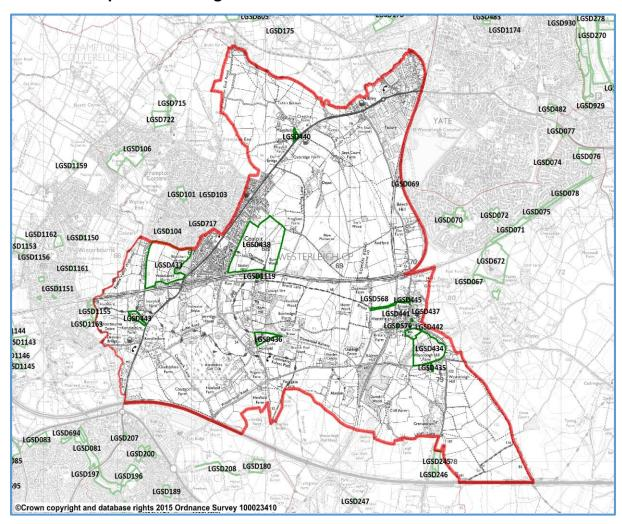
# South Gloucestershire Policies, Sites and Places Plan: Local Green Space Designation Consultation

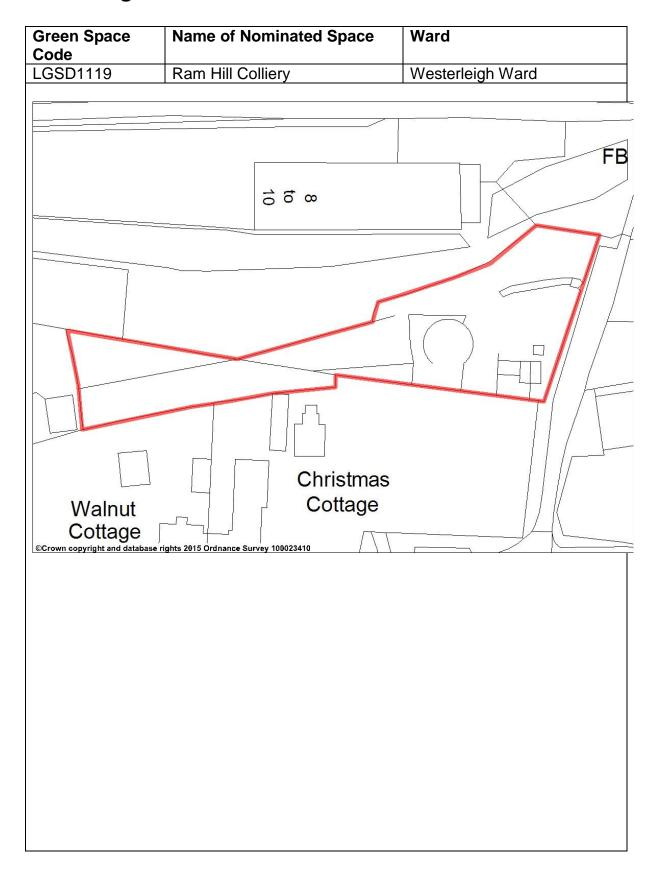
#### Introduction

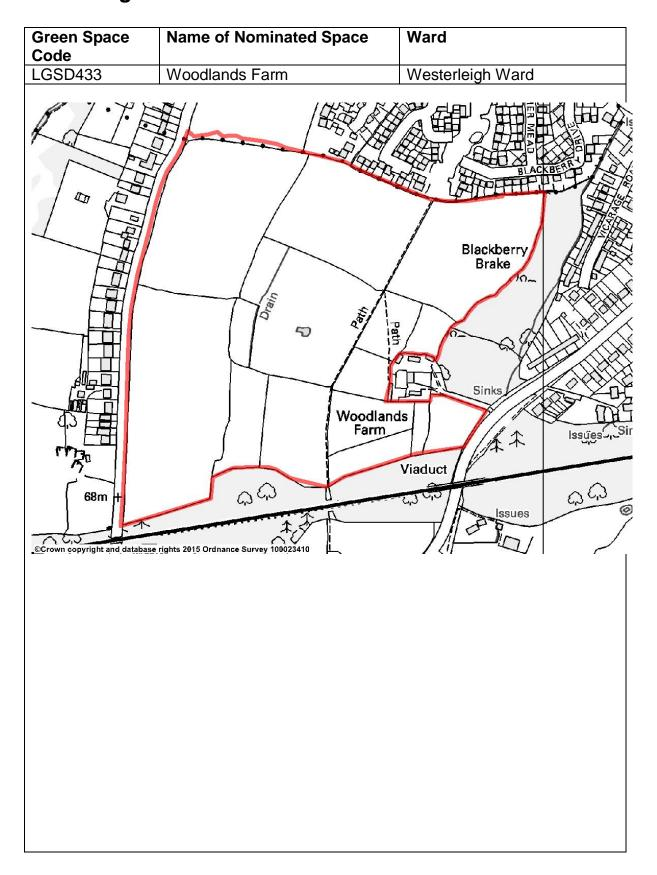
This document should be read in conjunction with the List of Nominated Local Green Spaces, available from: <a href="www.southglos.gov.uk/policiessitesandplaces">www.southglos.gov.uk/policiessitesandplaces</a>.

The overview map below shows the parish boundary and the Local Green Spaces which have been nominated within the stated Parish or unparished area. The tables that follow below display a map of each of the nominated Local Green Space; the name of the nominated space submitted; its code; and the Ward it is located in is also listed.

#### **Overview Map of Westerleigh**







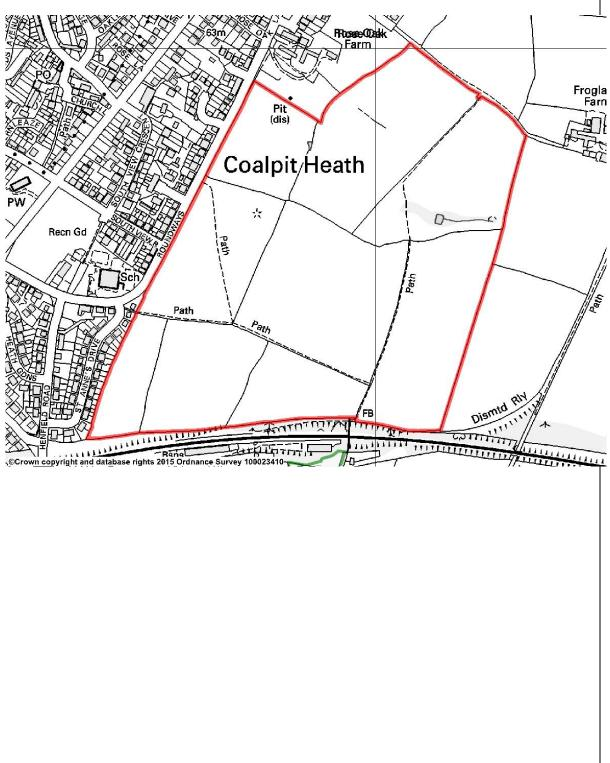
Green Space Code	Name of Nominated Space	Ward
LGSD434	Kingshill (Rear of Westerleigh)	Westerleigh Ward
Playing Field		Westerleigh Ward  Thill Fam  To be a season of the season

Green Space Code	Name of Nominated Space	Ward
LGSD435	Logger Steps	Westerleigh Ward
LGSD435		ungalow The Bui
©Crown copyright and database	rights 2015 Ordnance Survey 100023410	

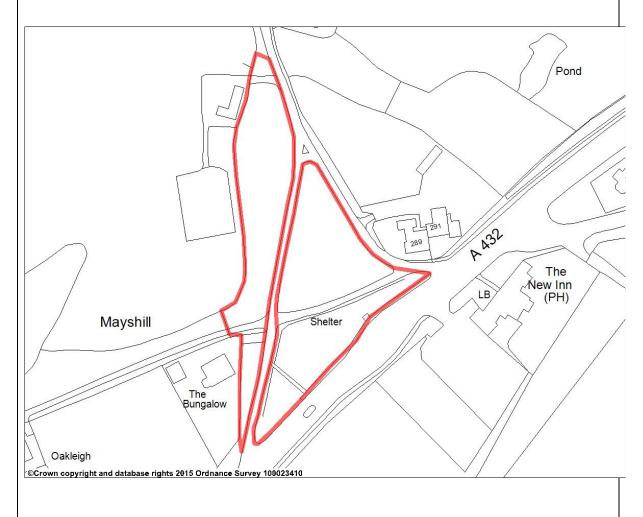
Green Space Code	Name of Nominated Space	Ward
LGSD436	Bitterwell Lake/Newman Field	Westerleigh Ward
Bitterw  Askeside View Overflow  The Chalet	Martin Croft Martin Croft Brake Car Park Pan Play Area	Westerleigh Ward  Post  Port  Port

Green Space Code	Name of Nominated Space	Ward
LGSD437	The Pound	Westerleigh Ward
©Crown copyright and database	rights 2015 Ordnance Survey 100023410	

Green Space Code	Name of Nominated Space	Ward
LGSD438	Fields to edge of settlement boundary between Roundways and the Railway (Coalpit Heath)	Westerleigh Ward

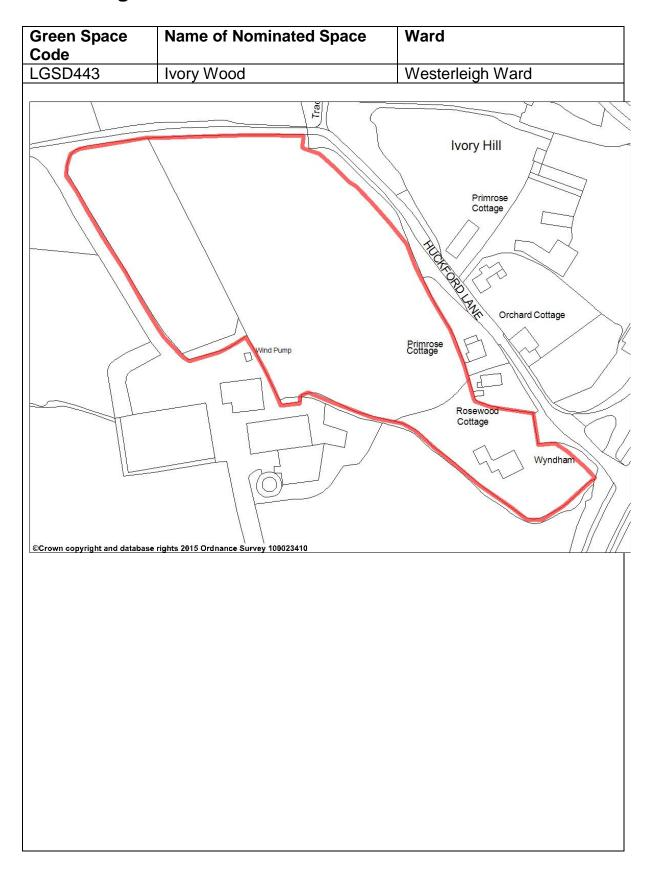


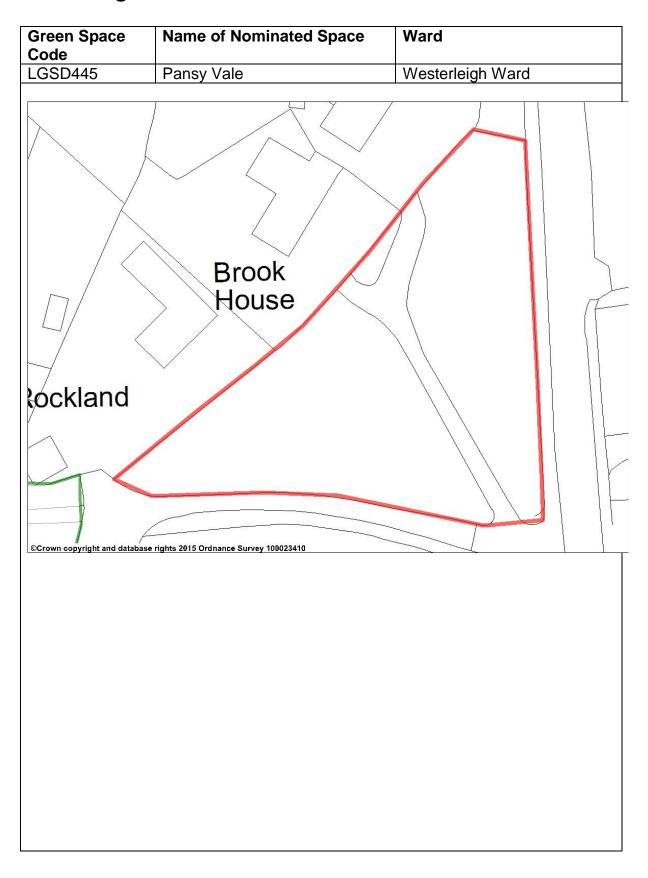
Green Space Code	Name of Nominated Space	Ward
LGSD440	Mayshill (parcel of land opp New Inn Badminton Road to access to Frampton End Road)	Westerleigh Ward



Green Space Code	Name of Nominated Space	Ward
LGSD441	War Memorial and village triangle in westerleigh	Westerleigh Ward
©Crown copyright and database	War Meml rights 2015 Ordnance Survey 100023410	

Green Space Code	Name of Nominated Space	Ward
LGSD442	Westerleigh playing field	Westerleigh Ward
PH The old Stores Ye Olde Inn Myfia	St James's Church	Hall  A Company of the Company of th
	Playing Field	The Laurels
©Crown copyright and database	rights 2015 Ordnance Survey 100023410	





Green Space Code	Name of Nominated Space	Ward
LGSD568	Pansy Vale and the RUPP From Pansy Vale to Broad Lane	Westerleigh Ward
©Crown copyright and database	Westerleigh rights 2015 Ordnance Survey 100023410	Level Crossing  Level Crossing  MP 121.5

Green Space Code	Name of Nominated Space	Ward	
LGSD570	Green Area at top of Mill Crescent - *** the bench is a meeting place in the centre of the village***	Westerleigh Ward	
		1	
©Crown copyright and database	rights 2015 Ordnance Survey 100023410		